PORTFOLIO

RICHA NARVEKAR

URBAN DESIGN

TERRITORIAL CAMPUS:
ARCHAEOLOGICAL UNIVERSITY OSTIA
(ACADEMIC)

URBAN + WAYFINDING DESIGN

MASTERPLAN FOR MEDICAL CAMPUS (GOA,INDIA (2015)

URBAN + MOBILITY DESIGN

REIMAGINING MANEK CHOWK (AHMEDABAD,INDIA (2015)

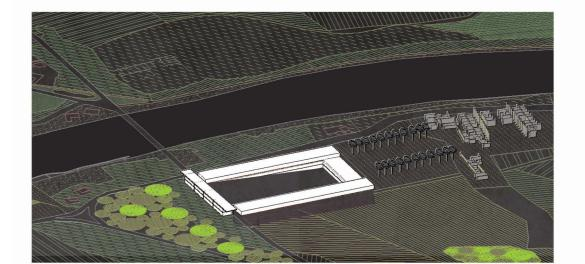
TERRITORIAL CAMPUS:AN APPARATUS FOR THE REAPPROPRIATION OF OSTIA ,ROME,ITALY

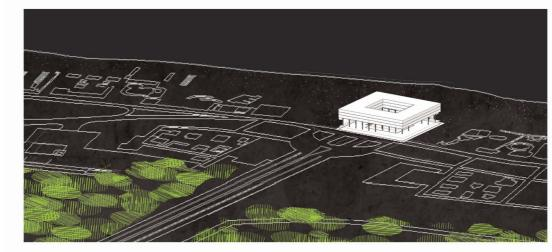
(RICHA NARVEKAR, MASTERS THESIS, THE BARTLETT, UCL, 2014)

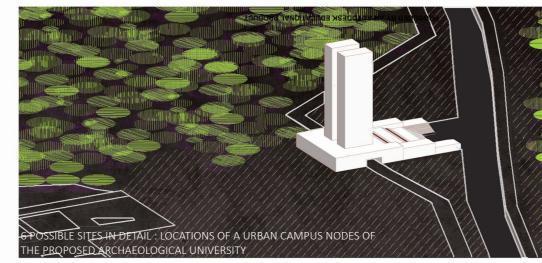
The territory of Ostia is read as the result of the intersection (or absence of intersection) of different components: a seaside resort, a neighborhood of Rome, an agrarian landscape and a world level archaeological site. The growing disparity between these components arises out of a greater urbanising apparatus: tourism , which , if allowed to grow unchecked , threatens to flatten the urban identity of Ostia into the same touristic mass that other coastal touristic sites on the Mediterranean , such as Benidorm and Rimini are made of.


The project seeks to expand on the prolific archaeological heritage of Ostia to create a new unifying apparatus that counters this :Through a series of strategic and site specific interventions, it aims to expose possible intersections of these territorial components through the idea of a Territorial Campus.




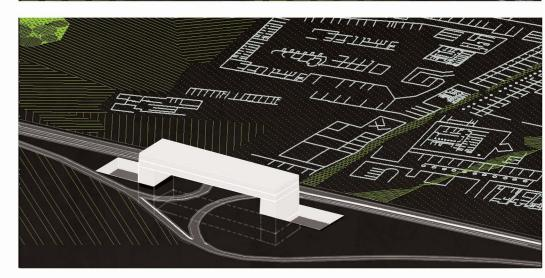





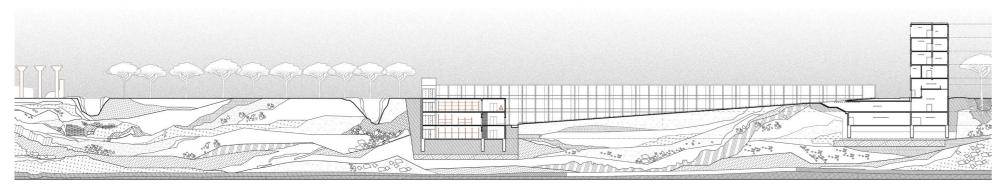












SITE NO. 6: LAB + HOSTEL OF ATHE ARCHAEOLOGICAL UNIVERSITY
PLAN AND CROSS SECTION SHOWING UNIVERSITY RESIDENCES FLANKING A SLOPED PLANE, THAT FORGES A VISUAL CONNECTION FROM THE ROAD LEADING INTO OSTIA FROM FCO AIRPORT, TO THE ARCHAEOLOGICAL RUINS IN THE DISTANCE



SITE NO. 6: LAB + HOSTEL OF THE ARCHAEOLOGICAL UNIVERSITY
VIEW SHOWING UNIVERSITY RESIDENCES FLANKING A SLOPED PLANE, THAT FORGES A VISUAL CONNECTION FROM THE ROAD LEADING INTO OSTIA FROM FCO AIRPORT, TO THE ARCHAEOLOGICAL RUINS IN THE DISTANCE



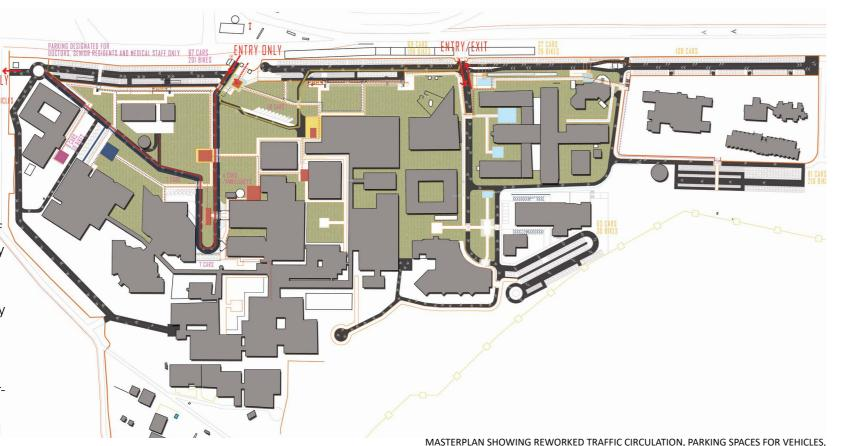


MASTERPLAN FOR
GOA MEDICALCOLLEGE
(GMC) CAMPUS

COMMISSIONED TO

ARCHITECTURE T- TALLULAH D'SILVA

The GMC Campus at Bambolim, Goa is the only fully equipped government hospital in the state of Goa. Its operations are overseen by the Goa State Infrastructure Development Corporation (GSIDC), a state regulatory body that routinely hires out private service providers, including architects and designers to create new buildings on the campus. Since the very first masterplan for the campus was laid out in the 1970s, there have been several building

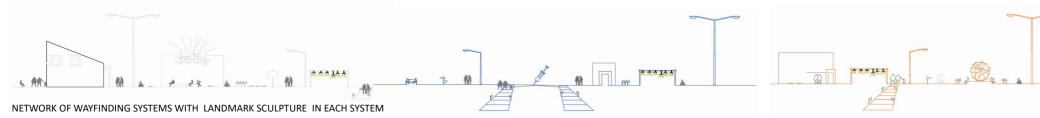


The GMC Campus at Bambolim, Goa is the only fully equipped government hospital in the state of Goa. Its operations are overseen by the Goa State Infrastructure Development Corporation (GSIDC), a state regulatory body that routinely hires out private service providers, including architects and designers to create new buildings on the campus. Since the very first masterplan for the campus was laid out in the 1970s, there have been several building additions and spatial changes to the campus, but there has never been an attempt to streamline or organise circulation between the component buildings. As a result, wayfinding on the campus today is a nightmare. Parking is completely unregulated and has occupied all open space all over the campus, leaving very little quality pedestrian space. This is also the only medical college in the state with students on campus




MARK BETWEEN 2 MAJOR GOAN CITIES, THIS SCREEN ALSO SERVES AS AN INTERESTING URBAN ART WALL

ENTRY AND EXIT POINTS AND PLAN OF WAYFINDIING SYSTEMS





3D VISUAL SHOWING PARKING/ PEDESTRIAN RELAXATION SPINE AND WAYFINDING SCULPTURE ALONG EMERGENCY ROUTE



and provides very little quality outdoor space for students.

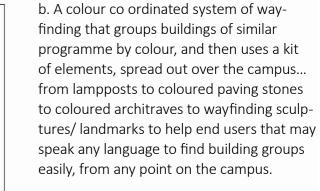
As GMC is a government hospital, and the largest segment of its clientele/patients come from the lowest economic strata of society, one sees a lot of public transport users and pedestrians come into and use the campus. But poor parking facilities and lack of quality pedestrian space makes the experience of navigating the campus a very difficult one for them.

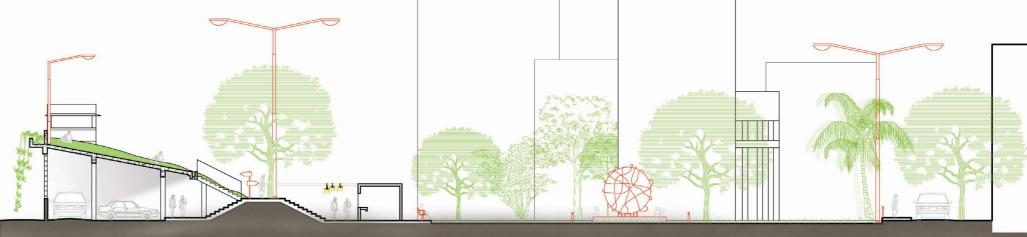
Our response to the brief we were given: i.e. to organise circulation and parking was to make 2 primary interventions:

a. A parking spine along the front of the campus that takes cares of 90% of the parking needs of the campus, and doubles up as a green pedestrian zone above.



CAMPUS PLAN SHOWING BUILDING GROUPS





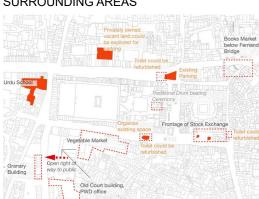
PROPOSED CROSS SECTION SHOWING PARKING/ PEDESTRIAN SPACE, KIOSKS AND WAYFINDING ELEMENTS

REIMAGINING MANEK CHOWK AHMEDABAD, GUJARAT, INDIA

COMMISSIONED TO EMBARQ INDIA
(WRI ROSS CENTRE FOR SUSTAINABLE STUDIES)

Manek Chowk is a historic urban square in Old Ahmedabad, in close vicinity to the Jama Masjid and tombs of the King and Queen- Raja no Hajiro and Rani no Hajiro. Over time and change of demographic in the area, it has still survived as a very important, vital urban square for the inhabitants of the old city.

ANALYSIS OF OPPORTUNITIES IN THE SURROUNDING AREAS

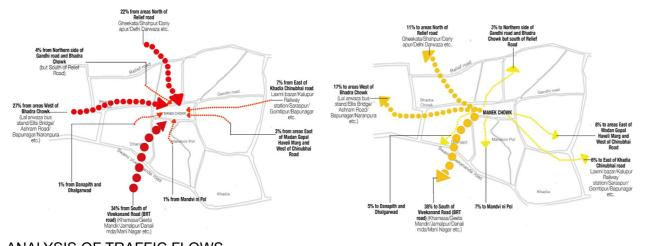




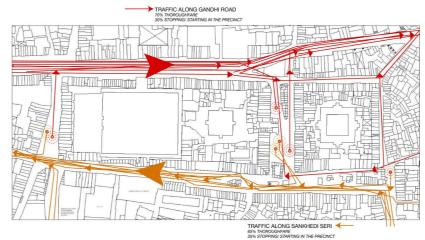
Over time, owing to increasing traffic and disorganized vending, the area has become progressively more difficult for pedestrians to use.

Embarq's project proposal analyses the traffic flows in the area and reimagines how these can be redirected to create better pedestrian access and walkways.

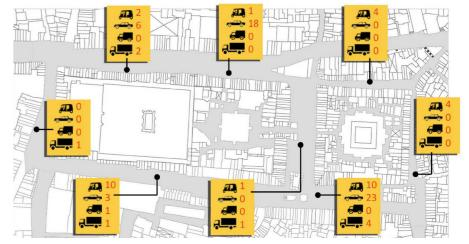
Proposal shows Areas outside the main entrances into the historic Jama Masjid with new paving to indicate pedestrian and hawker zones.



ANALYSIS OF TRAFFIC FLOWS



ANALYSIS OF VEHICULAR TRAFFIC AND TYPES





Organizing infrastructure for informal vending/hawkers was a an important feature of the exercise of as well.

Simple differentiations in paving colour and divisions of the indicated area into occupiable/ leasable parcels were the key design intervention. This is accompanied by characteristic signage in strategic locations.

The square itself is a site of multifarious diurnal activities including local cattle grazing in the early morning, parking and general hawking in the day time and food vending- with tables and chairs being set into the square in the evenings.



MANEK CHOWK 11AM-5PM

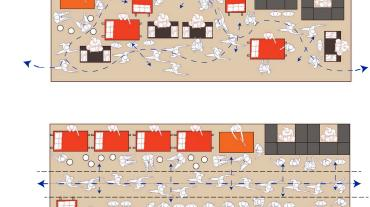


MANEK CHOWK 6PM-12AM



ANALYSIS OF VENDOR TYPES AND PROPOSAL TO ORGANIZE

Immovable typology





To aid in expanding the social-informal vending areas to an area of historic value asphalted areas and allowing for valuable in close proximity--existing service build- social exchanges which would continue to ings/ informal enchroachments are promaintain the urban character of the area. posed to be rehabilitated close by, and a raised performance space was created in front of the old stock exchange building.

This would help in keeping traffic to the



AREA AROUND OLD STOCK EXCHANGE

